For seminar handouts and more info, please visit or contact: Website: CreationMattersMinistries.org Email: CreationMattersMinistries@gmail.com

reation Matters -Ministries

Seminar Presentations

Why Creation Matters
The Origin of the Universe, the Age of the Earth
The Origin and Diversification of Life
Flood Geology and Fossils
Dinosaurs and Noah's Ark
The Ice Age and Post-Flood Civilization

The Ice Age







Creationist **HEAT** Theory

Iruncated Time

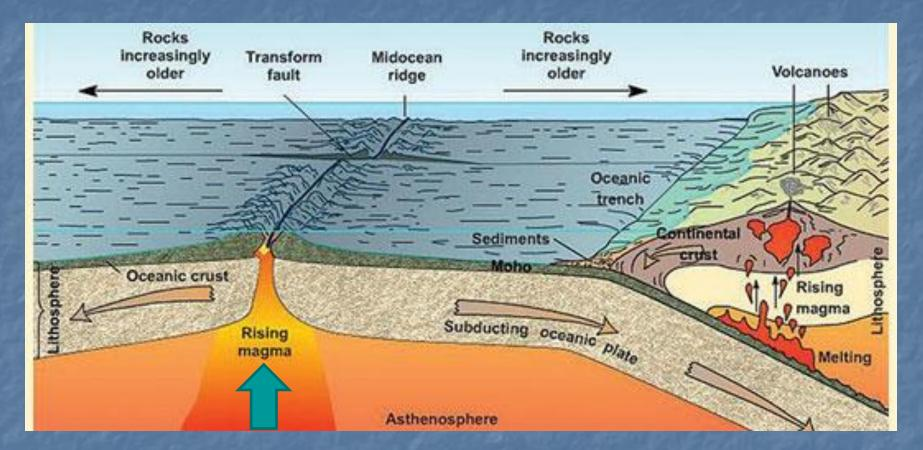
More <u>A</u>erosols

More **Evaporation**



4

Hot Oceans



...the fountains of the great deep were broken up... Gen 7:11

More High Latitude Evaporation and Precipitation (Snow)



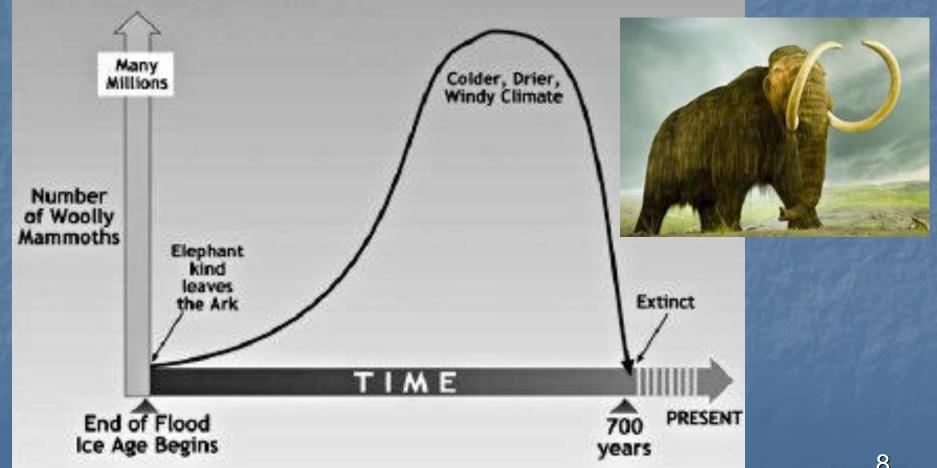
Confirmed by meteorological computer models

More <u>Aerosols</u> in the Atmosphere

Volcanic eruptions

Condensation nuclei for precipitation
 Reflected sunlight > cooler summers ,

Truncated (shorter) Time One Ice Age – ~700 Years



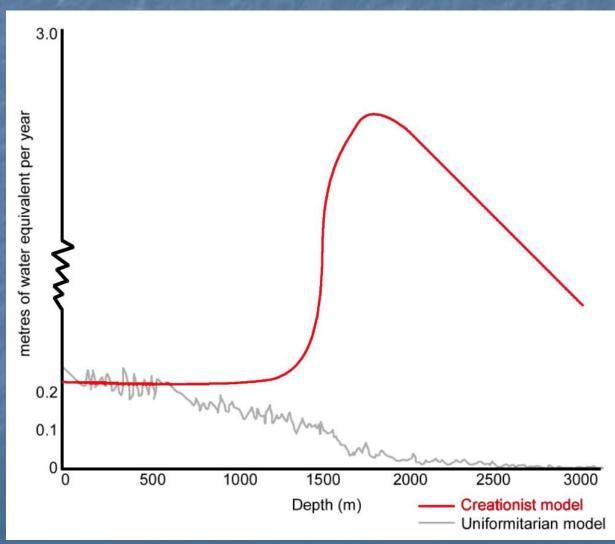
Rapid Glacial Ice Accumulation



Crater Glacier – Mt. St. Helens
Depth of over 300 ft after 40 years


9

Ice Accumulation during the Ice Age



10

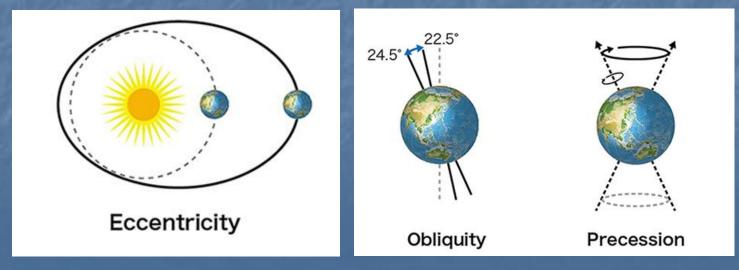
Inter – glacial Periods



More volcanism – ice sheets advance
 Cooler summers keep snow from melting
 Less volcanism – ice sheets retreat

Creationist Ice Age Model HEAT model (a post-flood Ice Age) Hot oceans - Seafloor spreading/mid-ocean ridges Evaporation Aerosols - much volcanism – seen in rock layers Truncated Time – about 700 yrs Ice sheet accumulation Faster during Ice Age – Crater Glacier Woolly mammoth extinction Inter-Glacial advancing and retreating ice

Secular Theories of the Ice Age Multiple ice ages over millions of years There are about 60 theories (currently) Ice age origins are considered a mystery Most popular theory: Astronomical (Milankovitch) Theory – earth tilt/orbit

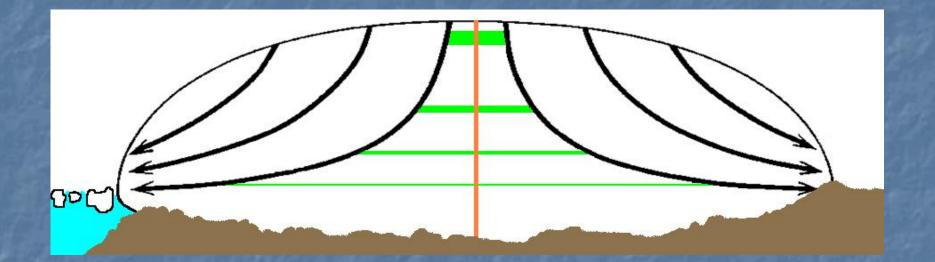


Seafloor Sediment & Ice Cores



Drilled to determine earth's past climate such as the ice age(s)
 Interpreting "rings"/layers is difficult

Ice Flow Model



Used to determine age of ice core layers
 Model is used to calculate amount of thinning
 <u>Model assumes</u> ice sheets existence for millions of years

Ice Cores - Interpreting the Evidence According to their Worldview

Ice core

layers

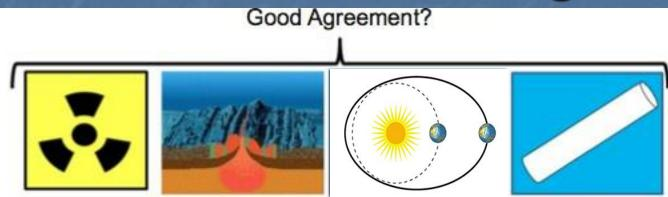


"Annual rings"



16

Circular Reasoning



"Orbital tuning" of Ice Flow Model:
Date ice cores by seafloor sediments
Date seafloor sediments by the ice cores
calibrate radioisotope dates
All "checks" and models assume millions of years of earth history

Ice Age People?



Biblical Post-Flood Events (approximate dates)

End of the 1-year global flood – (2400/2300 BC) God commands Noah to "fill the earth" (Gen 9:1) Re-establishing civilization (Gen 4:2, 17-22) Ice Age lasted about 7 centuries □ Glacial Max about 1900-1800 BC (at ~500 years) Ended about 1700-1600 BC Babel Dispersion (Gen 11:5-9) Due to disobedience (not dispersing) (Gen 11:1-4) Probably started about 2150-2100 BC

How Much Ice? Glaciation



Max coverage – 20 - 30% of land area Increased rainfall in middle latitudes

Middle Latitude Rains - Lush

Sahara – once well-watered lakes and rivers

- Rock etchings of tropical animals, fishermen
- Bones of aquatic animals found
- Ground-penetrating radar finds large drainage
- Nevada Great Basin, Lake Bonneville in Utah

 Sarasvati River (Pakistan/India) – Vedic literature ... now dried up

 Lake Titicaca (Peru) larger with port city Tiahuanaco ... <u>now</u>
 5 miles from the shoreline.



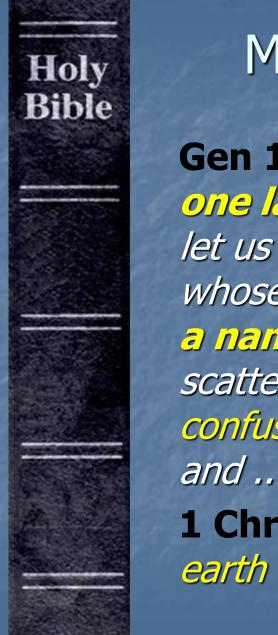


"Ice Age People" in the Bible

Job (and Abraham) lived during the Ice Age
More references in Job to snow and ice than any other Bible book
Job 6:15-16 streams...are dark because of the ice, And into which the snow vanishes.

Job 38:22,29 "Have you entered the treasury of snow ... From whose womb comes the ice? And the frost of heaven, who gives it birth?

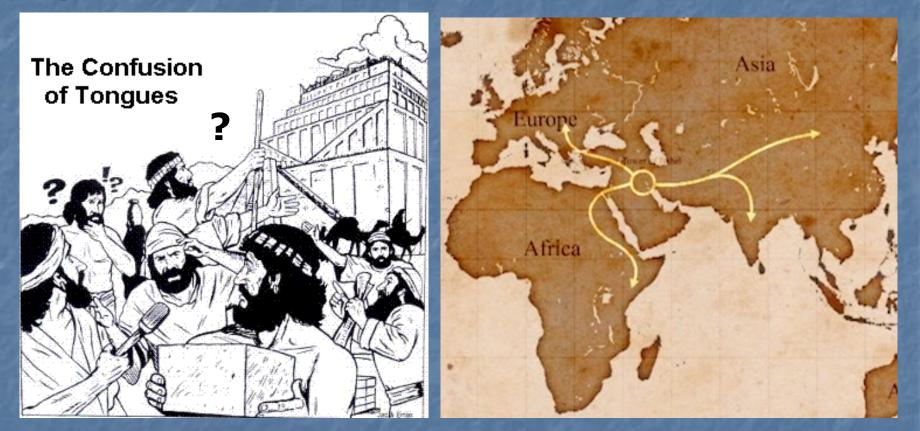
Ice Age Weather Referred to in other Cultures Incas (Peru), Tarahumara (Mexico), Mataco (Argentina) there was cold, earthquakes, volcanoes, darkness continual cloud cover Mayan writings "there was much, hail, black (volcanic ash-filled) rain, mist and indescribable cold "sunlight did not return until the twenty-sixth year after the flood."



Man's Rebellion (again)

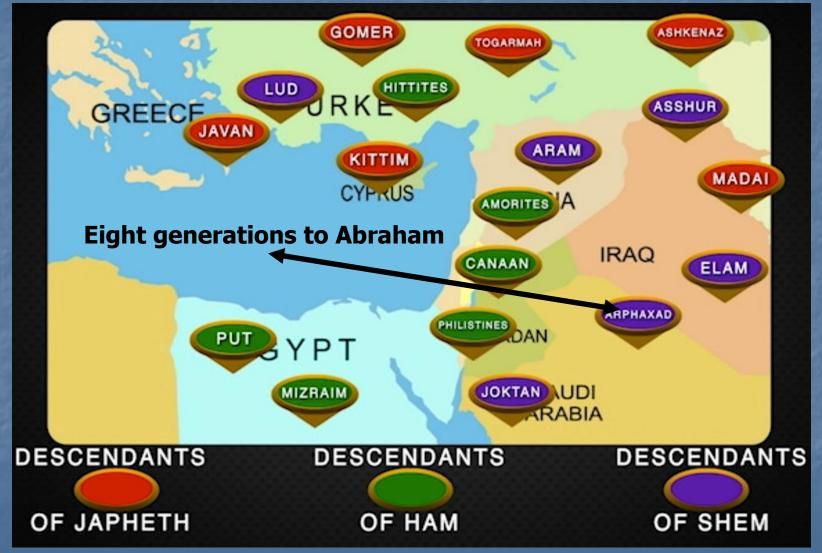
Gen 11:1,4,8,9 Now the whole earth had one language ... and they said, "Come, let us build ourselves a city, and a tower whose top is in the heavens; let us make a name for ourselves, lest we be scattered abroad ... "So ... the LORD confused the language of all the earth; and ... scattered them abroad ... 1 Chron 1:19 ... in (Peleg's) days the earth was divided.

Division of Nations (Ch 10-11) (Begins 100 to 150 years After the Flood)

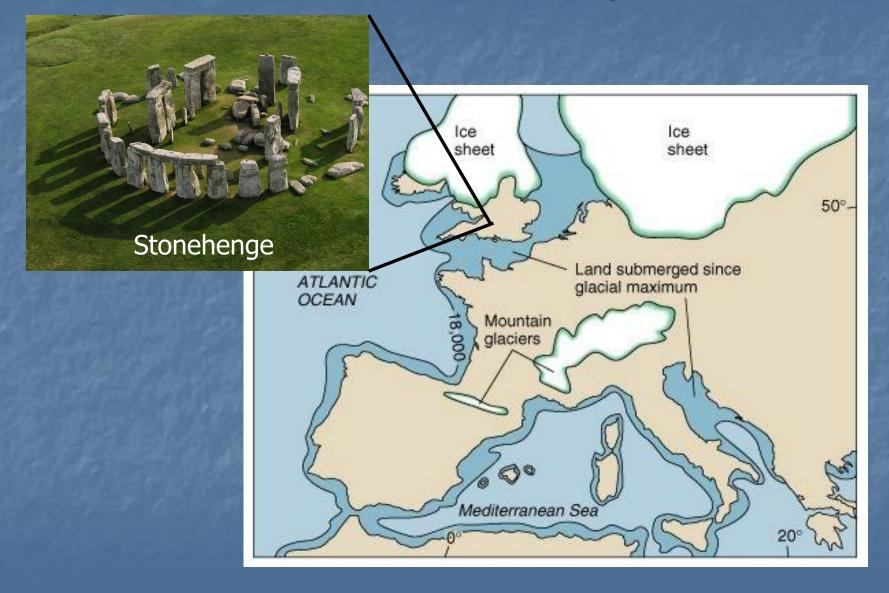


God confused their language – people scattered
 People groups migrated in all directions

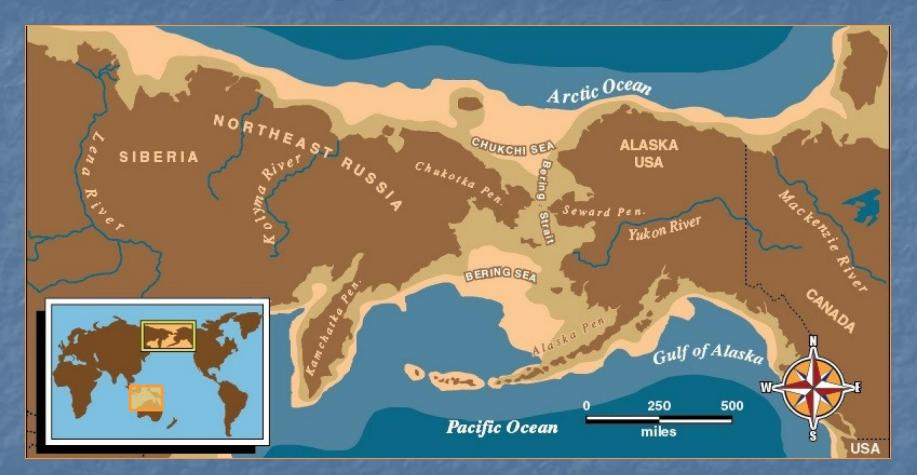
50-70 Proto-Language Groups



Sea Level Drop



Ice Age Land Bridges



Connecting Eastern-Western Hemispheres and Asia-Australia due to <u>sea level drop</u> 29



Emigration to (and from) the Americas

American settlement



Delaware (Lenni-Lanape) Indians



Mammoth on "Lanape Stone"

 Creation ("Thinking Grandfather")



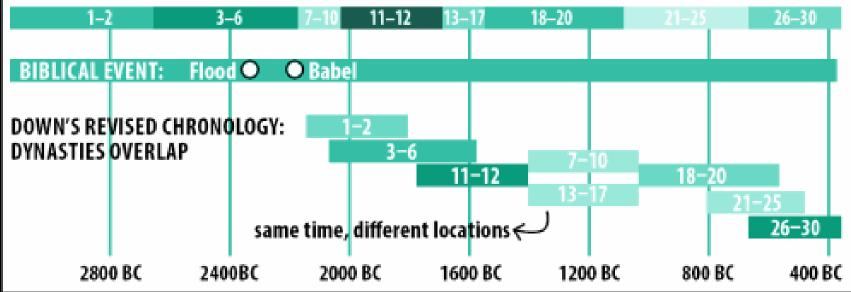
Corruption from a snake.....great Flood

Migration over the Bering Strait and across the continent to the east

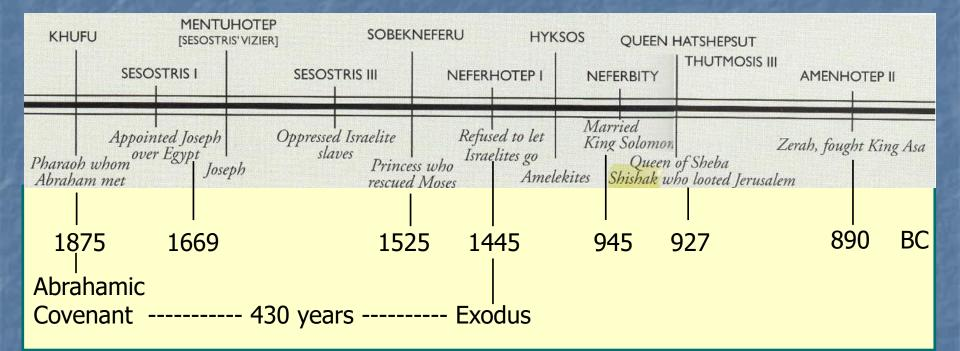
Migration confirmed by genetic (DNA) research

Revised Chronology Establishing Civilizations
Nimrod → Mesopotamia/Sumeria (~2200 BC)
Mizraim → Egypt (~2150 BC)
Javan → Minoa/Greece (2089 BC per Eusebius)
India / China (~2100/2000 BC)

TRADITIONAL CHRONOLOGY: DYNASTIES IN SEQUENCE (Egypt)



Revised Chronology Aligned with the Bible



Not to scale. All dates are BC and approximate

Amazing Technology



Great Pyramid of Khufu (Giza)

Pyramids worldwide





Mexico





Guatemala

Ancient Navigators

Great Pyramid was the Prime Meridian
 Enabled the ancients to measure and map the earth
 Piri Reis map

Accurate map of Antarctica and showing lower sea level

 Navigators used a Archaeometer (Celtic Cross) - instrument like a sextant






The Olmecs Controversy
Did they sail west from North/Central <u>Africa</u>? *Popol Vuh* records they "sailed from the east"
DNA studies and archeologists disagree
Ancestors of Mayans and Aztecs





Great Lakes Copper Mining
Lake Tyranena (named after Tyre?)
Copper mining operation until ~1200 BC



Wooly Mammoths Grazing



Baby Mammoth found in Siberia (2007)




Flooding from Melting Mt Glaciers

Rivers and Lakes burst their banks and shorelines Many erosional features Probably caused the "Great flood" of China



The Bronze Tree of Sanxingdui



Complete tree. Fruit with knife-like (dangerous) leaves. <u>https://creation.com/the-bronze-tree-of-sanxingdui-genesis-artefact</u>

42

Tree of the Knowledge of Good and evil?



Serpent with feet





Sea level Rise from Melting Ice Sheets

Max rise at middle latitudes – perhaps 300'
Less rise at higher latitudes – isostatic rebound
It probably took decades; perhaps 200 years total



Mediterranean Megaliths



Submerged Pavlopetri city - Greece

Submerged Monument of Heracleion west of Alexandria, Egypt

Asian Megaliths



Submerged Yonaguni Monument – Joman Civilization, south of Japan Submerged city wall of Dwarka – west side of India

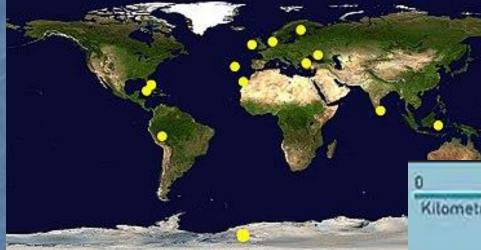
Earthquake to sink a City or Ice Age Sea Level Rise?



Submerged Cities

"Hmm, must have been an earthquake" "Yep, Ice Age and Bible history" 47

Atlantis



Many candidates



"...in front of the Pillars of Hercules." -- Plato

Takeaways

Real history <u>confirms the Bible</u> Single Ice Age modelled Ancient man not a neolithic brute beast People groups dispersed over land bridges Legends and historical artifacts found Revised Egyptian chronology aligns with facts and the Bible Climate change caused Mammoth extinction Megaliths confirm sea level post ice-age rise

